#### **Prohibited Street - Metro Routes**

#### LINE 1 (Wolverhampton to St Paul's Tramstop)

None

# <u>Birmingham City Centre Extension (St Paul's Tramstop to Birmingham Grand Central Tramstop)</u>

Colmore Circus Queensway B4 (portion of street west of Snowhill Train Station)

Bull Street B4 (Colmore Circus Queensway junction to Corporation Street junction)

Corporation Street B4 (Bull Street junction to Stephenson Street junction)

Stephenson Street B2 (Corporation Street junction to 21 Stephenson Street)

# <u>Westside extension Centenary Square Extension (Birmingham Grand Central Tramstop to Centenary Square Tramstop)</u>

Stephenson Street B2 (21 Stephenson Street to Pinfold Street)

Pinfold Street B2 (Stephenson Street junction to New Street junction)

New Street B2 (Pinfold Street junction to Paradise Street)

Paradise Street B1 (to Paradise Circus)

Paradise Circus B1 (from Paradise Street to Broad Street)

# <u>Westside extension (Edgbaston Extension Centenary Square Tramstop to terminus at 54 Hagley Road)</u>

Broad Street B1 (to Hagley Road)

Hagley Road B16 (A456) (to 115 Hagley Road)

#### **Eastside extension**

Bull Street B4 (Corporation Street junction to Dale End junction)

Dale End B4 (Carrs Lane junction to Albert Street junction)

New Meeting Street B4

Moor Street Queensway (Albert Street junction to Carrs Lane junction)

Park Street (Fazeley Street junction to Masshouse Lane junction)

Masshouse Lane (Park Lane junction to 22 Masshouse Lane)

Albert Street B5

Fazeley Street B5 (Queensway junction to Park Street junction)

Fazeley Street B5 (41 Fazeley Street to Benacre Drive junction)

New Bartholomew Street B5 (Fazeley Street junction to 36 New Bartholomew Street)

New Canal Street B5 (Banbury Street junction to Meriden Street)

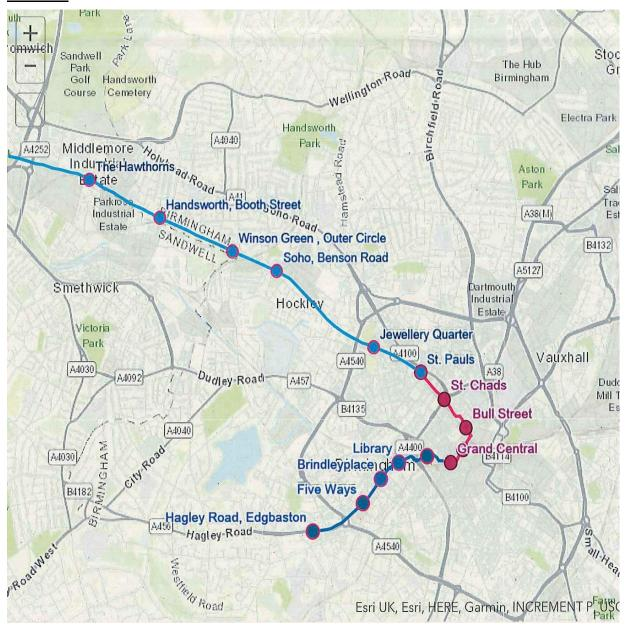
Meriden Street B5 (to Digbeth B4100 junction)

Digbeth B4100 B5 (Alison Street junction to Clyde Street junction)

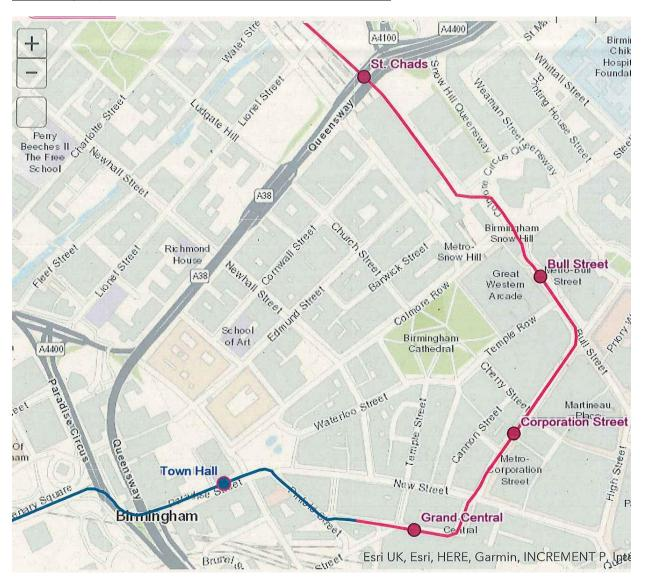
#### MAPS FOR ILLUSTRATIVE PURPOSES ONLY



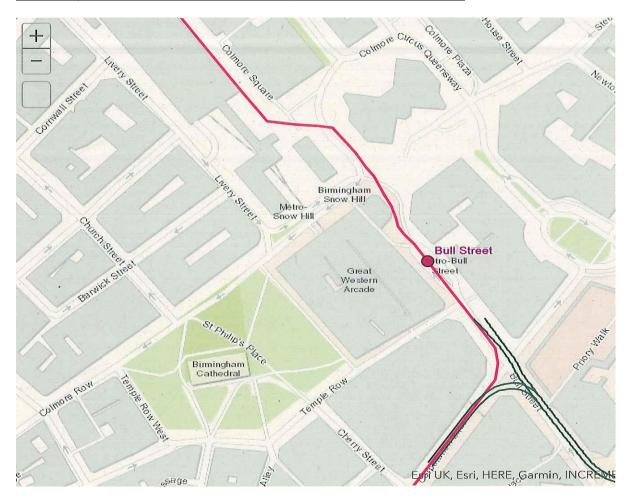
<u>Line 1, Westside Extension (Centenary Square Extension and Edgbaston Extension)</u>
<u>Overview</u>



#### Centenary Square Extension (St. Chads to Grand Central)



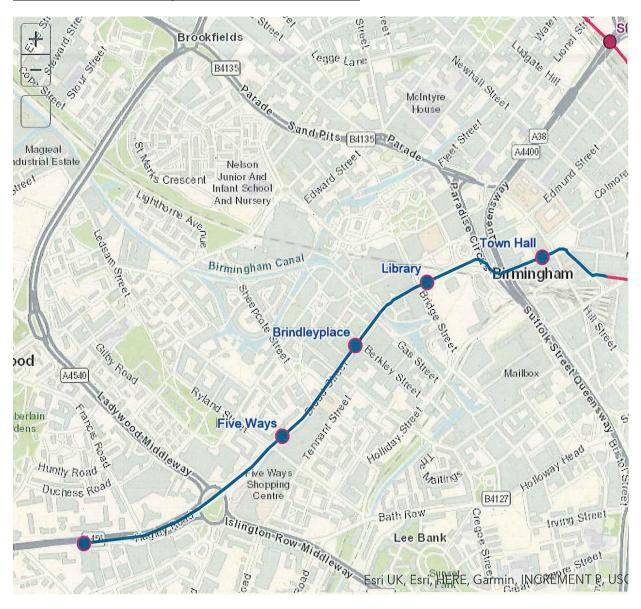
## Centenary Square Extension (Colmore Square to Corporation Street)



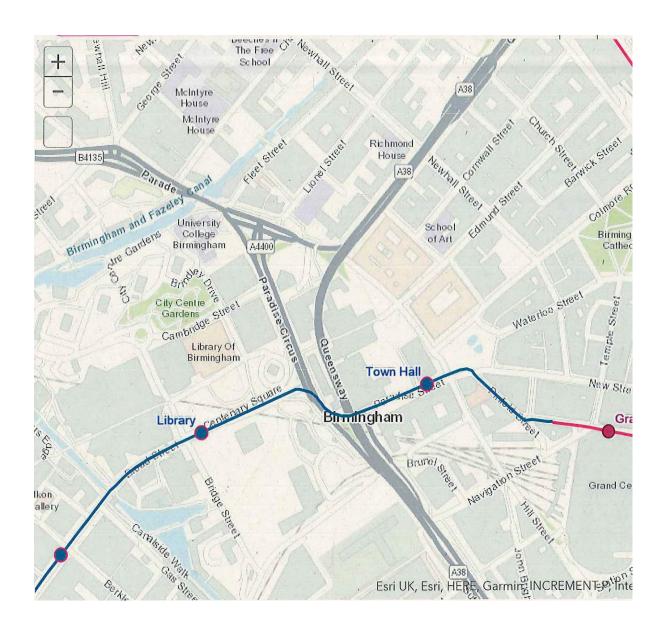
## Centenary Square Extension (Corporation Street to Stephenson Street)



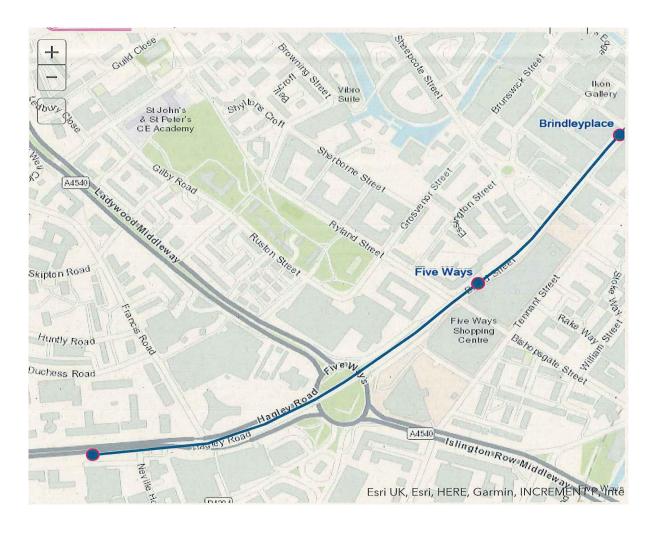
#### Westside Extension (Edgbaston Extension) Overview



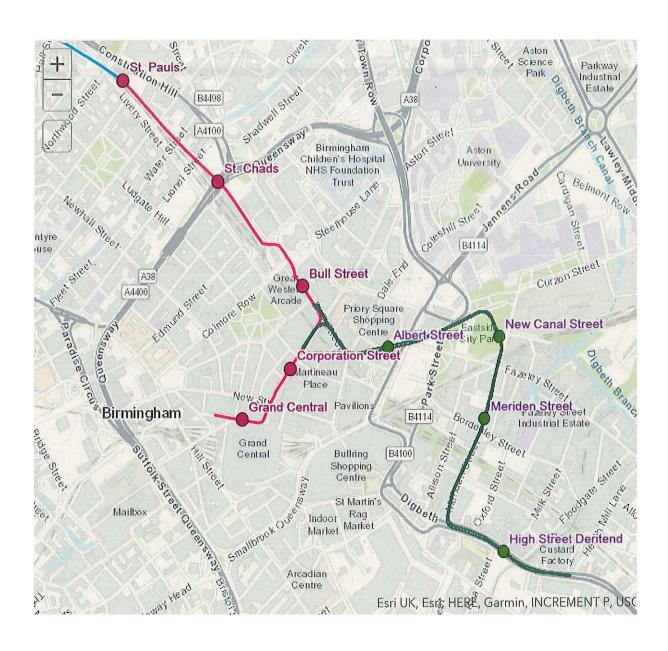
## Edgbaston Extension (Pinford Street to Broad Street)



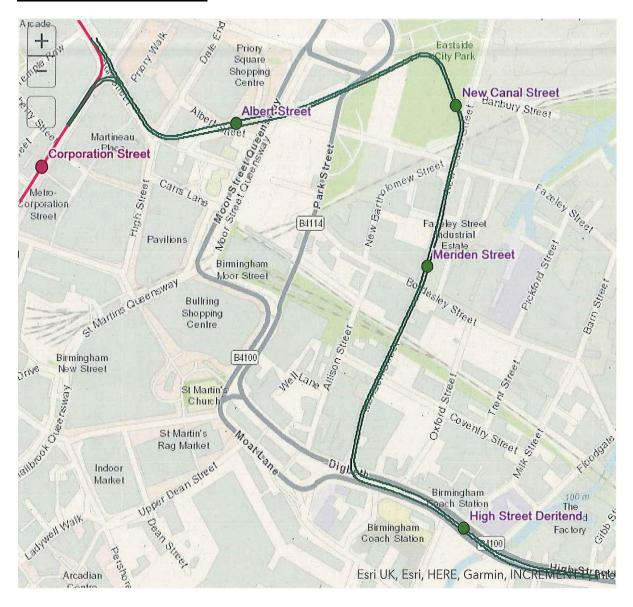
### Edgbaston Extension (Broad Street to Hagley Road)



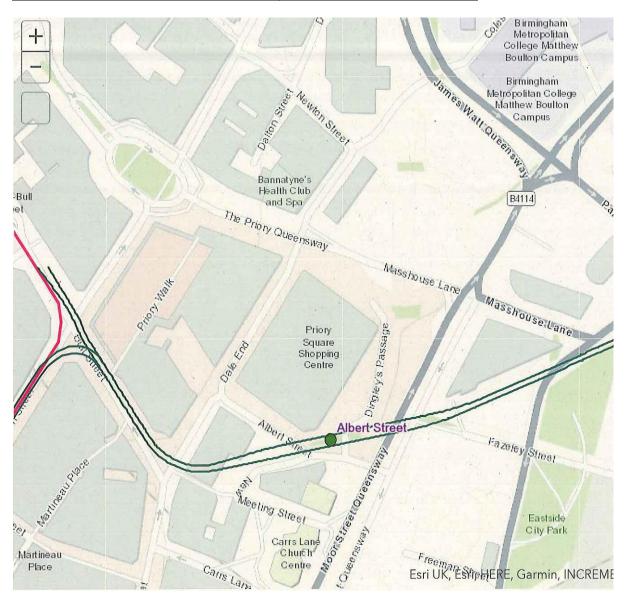
#### Westside Centenary Square Extension and Eastside Extension Overview



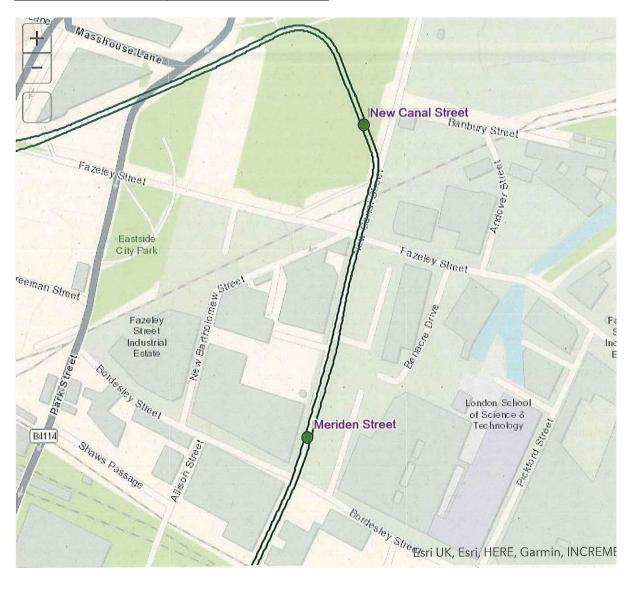
#### **Eastside Extension Overview**



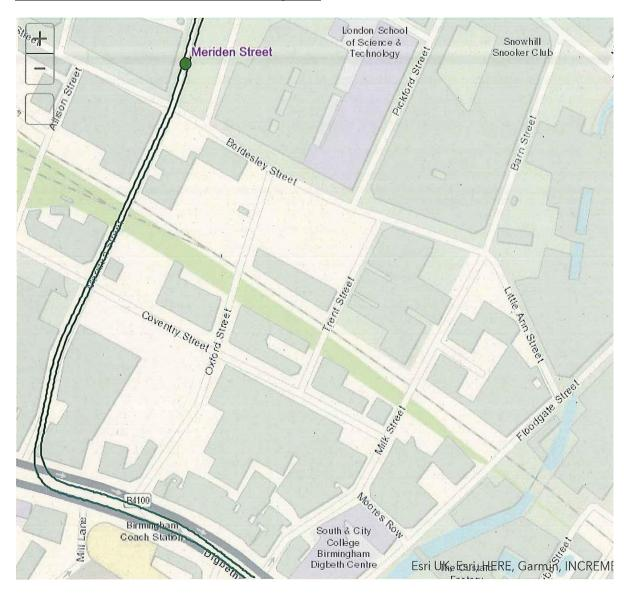
#### Eastside Extension (Bull Street to Fazeley Street and Masshouse Lane)



#### Eastside Extension (City Park to Meriden Street)



### Eastside Extension (Meriden Street to Digbeth)



### Eastside Extention (Digbeth to High Street, Deritend)

