www.birmingham.gov.uk/transportplan

# **Creating Places for People in Castle Vale**

Online briefing session 10 September 2020



Birmingham City Council

Making a positive difference everyday to people's lives

# **Session outline**

- Welcome & introductions
- Places for People policy context
- Emergency Active Travel Fund and approach taken
- Overview of low traffic neighbourhoods
- Initial engagement and feedback
- Pilot measures and next steps
- Future delivery
- Questions



# **Places for People in Birmingham**

- Reclaiming local streets for:
  - Walking
  - Cycling
  - Playing
  - Socialising
- Cleaner air
- Quieter
- Safer environment
- How? Less traffic





#### birmingham.gov.uk/placesforpeople Draft Birmingham Transport Plan (January 2020)

Prioritising active travel in local neighbourhoods



- Active travel walking and cycling will become how most people get around their locality most of the time.
- Cars will no longer dominate street life around homes and schools.
- Residential neighbourhoods and local centres will be places where people are put first.






## **Wider Policy Context**

- Birmingham Walking & Cycling Strategy (January 2020)
  - Develop low traffic neighbourhoods and car-free school streets, through filtered permeability, parking management & streetscape improvements.
- A Road Safety Strategy for Birmingham (October 2016)
  - Safer roads maintained, operated and improved in as safe a way as possible.
  - 20mph speed limits on residential roads and in local centres.
- Draft Clean Air Strategy (February 2019)
  - A city-wide approach to tackling air pollution, improving the wider transport network and increasing the range of cleaner journey options available.
  - Transport one of seven workstreams established as part of Route to Zero Taskforce in response to BCC declaring a climate emergency in June 2019.
- West Midlands On The Move Physical Activity Strategy (2017)



#### birmingham.gov.uk/placesforpeople Gear Change cycling & walking plan (July 2020)

- Residential side streets across the country can be blighted by rat-running. Low-traffic neighbourhoods will be created in groups of residential streets by installing point closures – for example, bollards or planters – on some of the roads.
- It would still be possible to access any road in the area, but motor traffic would not be able to use the roads as through routes.
- Accidents, pollution and noise will be dramatically reduced for residents.





#### birmingham.gov.uk/placesforpeople Transport impact from COVID-19 and lockdown

- Significant reduction in traffic levels overall
- Quieter streets and improved air quality, leading to creation of more pleasant residential environments across the city
- More people walking & cycling, generally for leisure/exercise
- People shopping more locally, often by foot or by bike
- Some issues around speeding and dangerous driving
- Challenges around public transport capacity & confidence
- Opportunities to lock in these benefits as lockdown eases



# **Emergency Birmingham Transport Plan** (May 2020)

- A low carbon, clean-air recovery after COVID-19
  - Safer space for walking and cycling
  - Enable social distancing
- Deliver low traffic neighbourhood pilots in at least two areas
- Identify how this will be extended across the whole city





# **DfT Emergency Active Travel Fund (EATF)**

- £2 billion package to create new era for cycling and walking
- To be used to implement temporary interventions to create an environment that is safe for both walking and cycling.
- To receive any funding, local authorities will need to demonstrate that they have swift and meaningful plans to reallocate road space to cyclists and pedestrians.
- The quickest and cheapest way of achieving this will normally be point closures... (which) can be used to create low-traffic filtered neighbourhoods. COVID-19 Emergency
- Made available in two tranches (Jul-Sep and Oct-Mar)

Active Travel Fund



Department for Transport



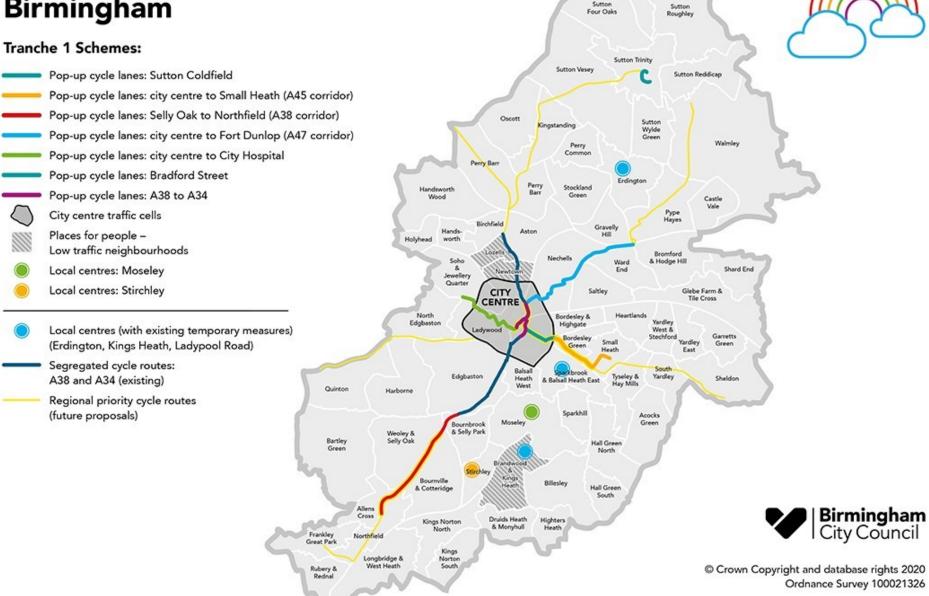
# EATF Tranche 1

Received confirmation of DfT funding (offer letter) on 7 Jul

Allocations	Indicative	Actual
West Midlands	£3,447,000	£3,847,155
Birmingham	£1,034,075	£1,130,982
BCC also contributing £500,000+ of match-funding		

 Included two low traffic neighbourhood pilots in Kings Heath and Lozells, alongside some early demonstration measures in Bournville, Castle Vale and Moseley ahead of further delivery as part of EATF Tranche 2 (Oct '20 – Mar '21)

#### **Emergency Active Travel Fund: Birmingham**



Sutton

Mere Green

## What are Low Traffic Neighbourhoods?

- Groups of residential streets where through trips by motor vehicles are discouraged or removed
- Residents can continue to drive onto their street, have visitors, get deliveries, etc
- Also look to reduce traffic and provide safer crossings and cycle routes on main roads
- By reducing the amount of traffic it's nicer to be outside, quieter, and safer to walk, cycle, play or chat





#### **Example from Enjoy Waltham Forest**



Orford Road, Walthamstow – before and after images <a href="https://enjoywalthamforest.co.uk/">https://enjoywalthamforest.co.uk/</a>

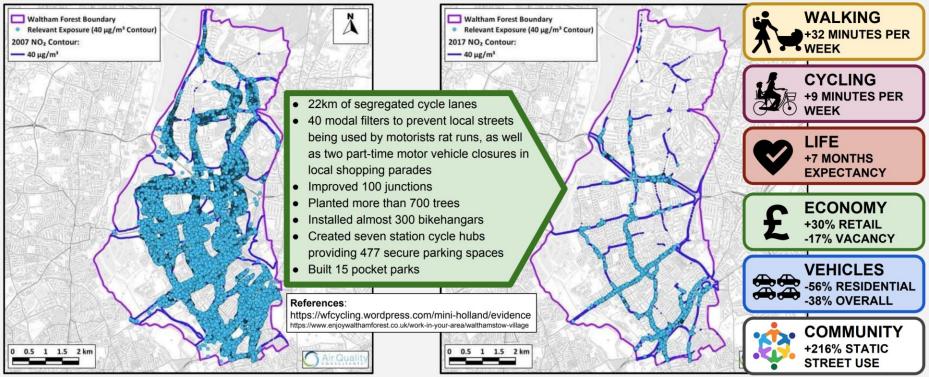
Making a positive difference everyday to people's lives PAGE 13



## **Benefits from Enjoy Waltham Forest**

#### **ACTIVE (LOW TRAFFIC) NEIGHBOURHOODS**

ENABLING RESIDENTS TO WALK AND CYCLE TACKLING CLIMATE CHANGE, CAR DEPENDENCY, CONGESTION, AND AIR POLLUTION







# Engagement

 The timescales we have had to work to and the restrictions in place have limited what we have been able to do so far

#### What we have done

- Commonplace digital platform
- Displayed posters
- Social media promotion
- Contactable via phone, text and email
- Discussions with Councillors
- Letter drops
- Comment boxes located in the area
- Online briefing sessions

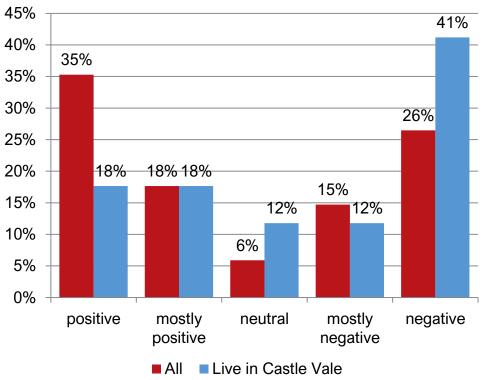
#### What we want to do

- Resident surveys
- Public meetings
- Drop-in events
- On-street 'pop-up' activities
- Design workshops
- Meet with community/resident groups
- Consultation on future proposals
- Involve people in monitoring
- Activities will need to be organised in line with latest guidelines and any requirements or restrictions in place at the time

# Castle Vale Places for People feedback (as of 8 Sep)

- 34 comments:
  - 17 live in Castle Vale
  - 16 do not live in Castle Vale
  - 1 didn't specify
- People can make more than one comment if they wish, can also sort feedback by number of respondents

#### How do you feel about Castle Vale being part of the Places for People project? (% of 34 comments, not of respondents)





#### Making a positive difference everyday to people's lives

# What do you think about the proposed modal filters on Yatesbury Avenue and Cosford Crescent?

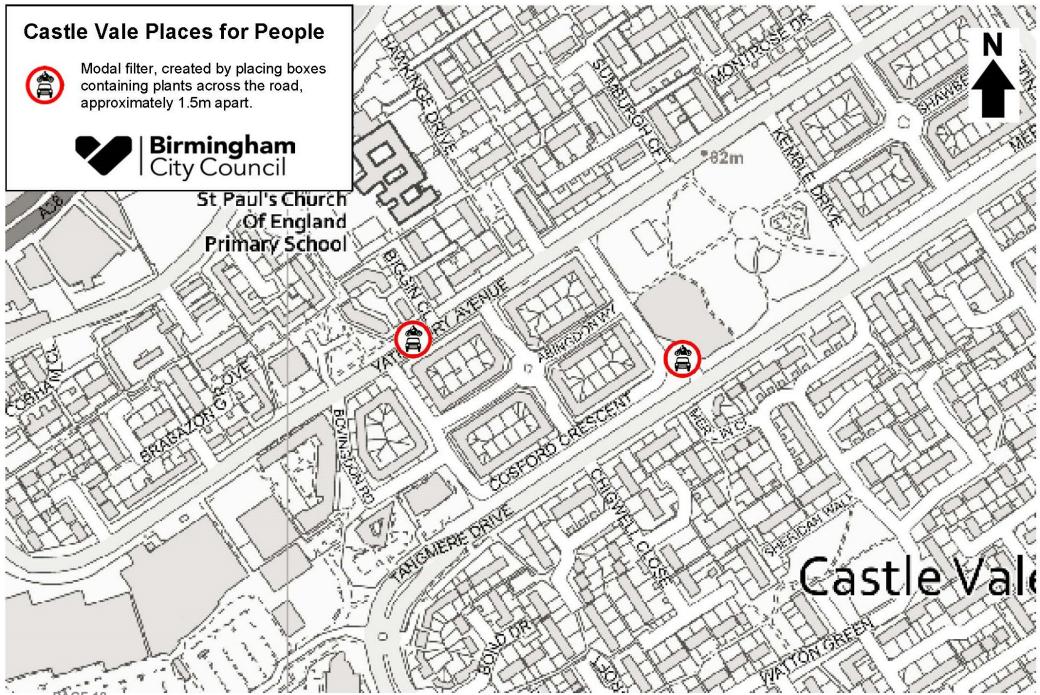


- "It is a good idea because this tends to be a fast road on the estate."
- "Blocking off will make the roads less attractive to through traffic, and quieter and safer for walking and cycling. A trial of this is good for Castle Vale"

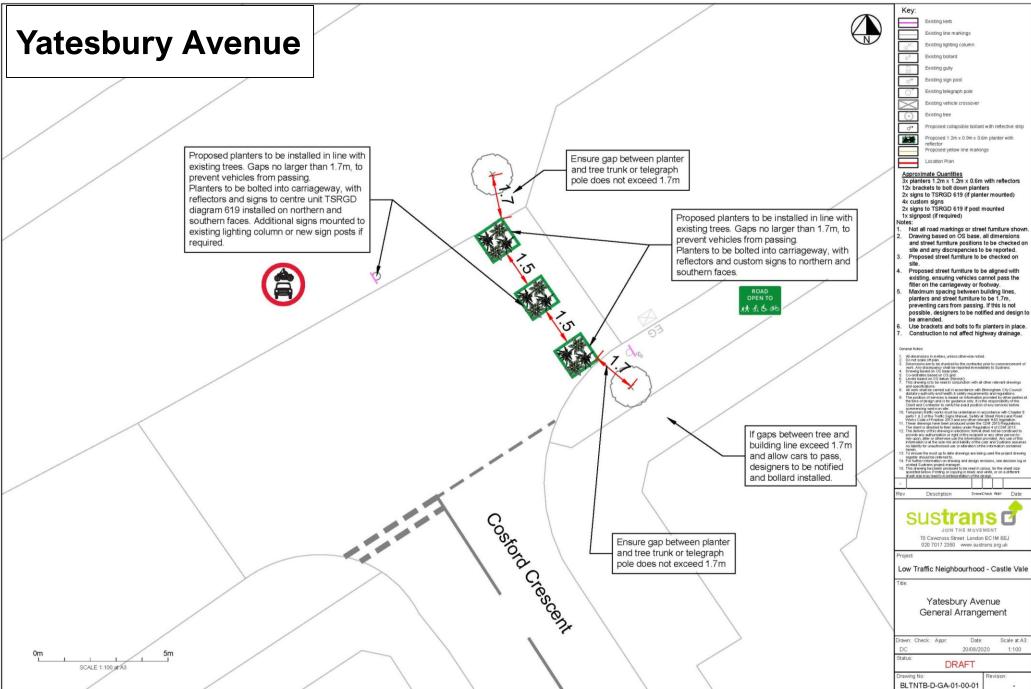


- "I live on this street and it's perfectly fine as it is."
- "I don't see any point in blocking off the end of Cosford Crescent. All that will happen is vehicles will divert through Kemble Drive"
- "Need several in this area, to avoid cars using Abingdon Way as a cut through, and surrounding roads, causing problems for these quiet streets."

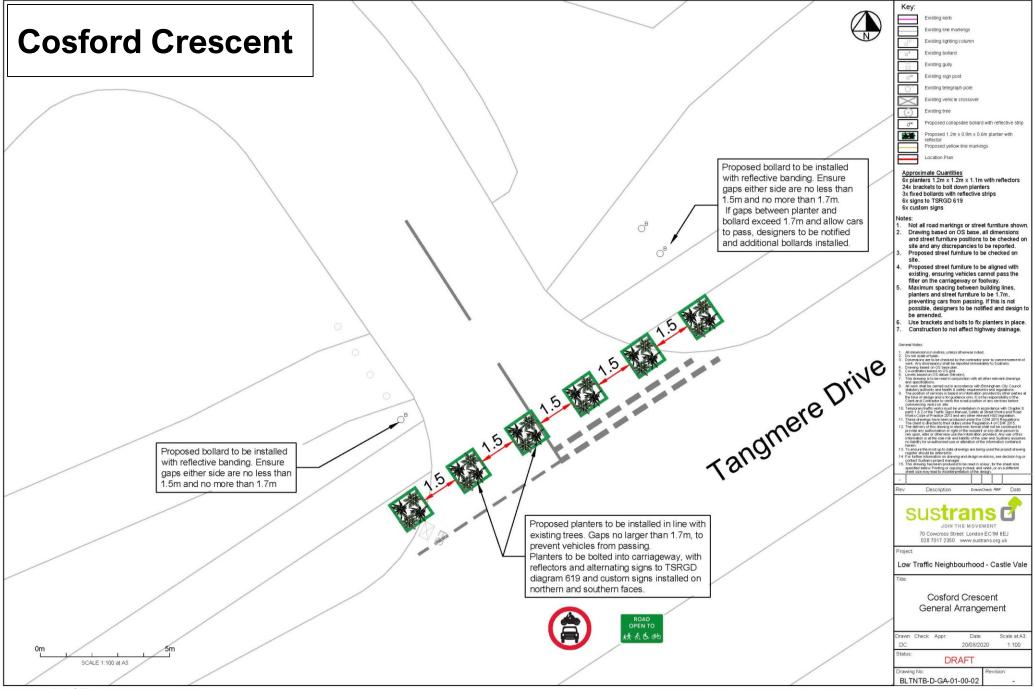




© Crown Copyright and database rights 2020 Ordnance Survey 100021326



dans coultorn Internier



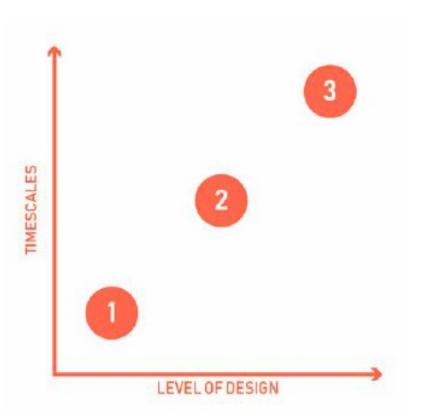
daryl coulborn meren

## The delivery process – a staged approach

Measures to be introduced in a staged approach and can evolve over the duration of the pilot:

- Stage 1: Quick, temporary changes to streets
- Stage 2: Starting to use street space differently
- Stage 3: Making changes more permanent?

# We want your views



https://covidmeasuresbirmingham.commonplace.is/overview



## The delivery process – a staged approach

#### Stage 1

 quick temporary changes to the street

#### Stage 2

- using the street space differently

#### Stage 3

 making changes more permanent?



NB: all design layouts will be adapted to be suitable for the particular location





#### **Next Steps**

- First trial measures will be implemented this month
- We hope to organise some pop-up community events around these where and if possible
- These are temporary trial measures initially and they will be monitored closely to assess impact
- There is potential for changes/modifications to be made or for them to be removed where necessary
- However, important to recognise that there is a 'bedding in' period with this approach, and it is necessary to allow a period of time before determining overall impact of measures
- This is the start of an engagement process for EATF Tranche 2

#### EATF Tranche 2

- Sep '20 informed of outcome of funding submission
- 6 month delivery plan:
- Oct '20 confirm study areas for further measures
- Nov '20 engagement with a wide range of residents and stakeholders to inform development and design work
- Dec '20 consult on draft proposals and layout options
- Jan '21 refine proposals in line with comments/feedback
- Feb '21 delivery of further measures (on a trial basis)
- Mar '21 begin review to inform next steps

Please use <u>https://covidmeasuresbirmingham.commonplace.is</u> for any comments on the proposals

Please contact <u>connected@birmingham.gov.uk</u> with any questions





Making a positive difference everyday to people's lives